Annexure 3

Visual Assessment Photographs

Haines Planning, 15 December 2020

PLANNING

VISUAL ASSESSMENT PHOTOGRAPHS

Photos taken between 2:12PM and 4:08PM on Tuesday 15 December

Photos taken with SONY SLT-A37

Auckland Harbour Bridge photos taken with 35mm lens equivalent of 60mm focal length, from upper deck of bus traveling southbound on the outside clip-on lane

Site visit conducted by Cameron W Browne as part of AEE reporting

Haines Planning Consultants Ltd


Address: Level 12, 17 Albert Street, Auckland 1010, New Zealand PO Box 90842, Victoria Street West, Auckland 1142, New Zealand Phone: 09 360 1182 Email: info@hainesplanning.co.nz Website: www.hainesplanning.co.nz

STRATEGIC | ENVIRONMENTAL | DESIGN | DEVELOPMENT



View of Maungawhau/Mount Eden from Auckland Harbour Bridge - Descent on Southbound lanes





View of Avoka Apartment from Day Street



View of Maungawhau/Mount Eden from Auckland Harbour Bridge - Descent on Southbound lane



View of Maungawhau/Mount Eden from Auckland Harbour Bridge - Ascent on Southbound lane



View of Avoka Apartments from Hopetoun Street Bridge






View of Maungawhau/Mount Eden from Auckland Harbour Bridge - Middle of bridge span on Southbound lane








View of Avoka Apartments from Day Street













View of Avoka Apartments from Day Street





Views of Avoka Apartments from Karangahape Road










Views of Avoka Apartments from Samoa House Lane







View of Avoka Apartments from Hopetoun Street Bridge



View of Avoka Apartments from Samoa House Lane



View of Maungawhau/Mount Eden from Hopetoun Street Bridge



View of Avoka Apartments from Hopetoun Street Bridge